Florin Perkins Materials Recovery Facility

Proposal to Increase Processing and Recycling Capability



Agenda

- Current Operations
- Proposed Changes
- Benefits
- Environmental Impact Review Findings
- Q&A



Current Operations

- 500 Ton Per Day Operation (TPD). Currently accepting 375 TPD.
 - Space Constraints (2.5 acres of 10-Acre footprint)
- MRF Sorting Operations with 40 Ton Per Hour Capability
 - Mixed Waste Streams: C&D and Mixed Residential/Commercial Debris
 - Single Waste Streams: Wood, Brush, Sheetrock, Concrete, Carpet, etc.
 - No Hazardous or Putrescible Waste Accepted
- Facility Diversion Rate of Over 75%
 - Third Party Certified Facility (by Recycling Certification Institute)

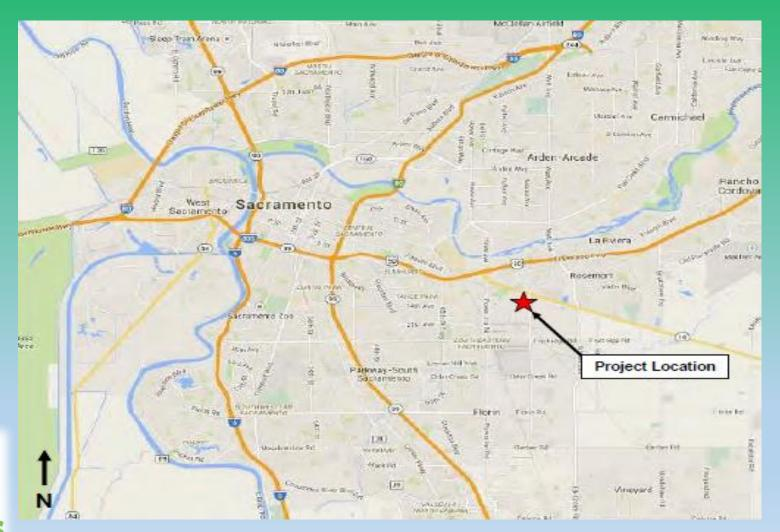


Proposed Changes

- 1000 TPD maximum allowed tonnage
 - 500 TPD Mixed Debris. 500 TPD Inert Material
- Wood Grinding Capability
 - Further Process Material to Increase Marketability in a Challenging Market
 - Reduce outbound wood traffic by 38%
- Concrete/Asphalt Crushing Capability
 - Further Process Material to Send to Market
- Composition Roofing Processing (optional)
- Materials Sales Yard
- New Office Structure



Site Location





Footprints



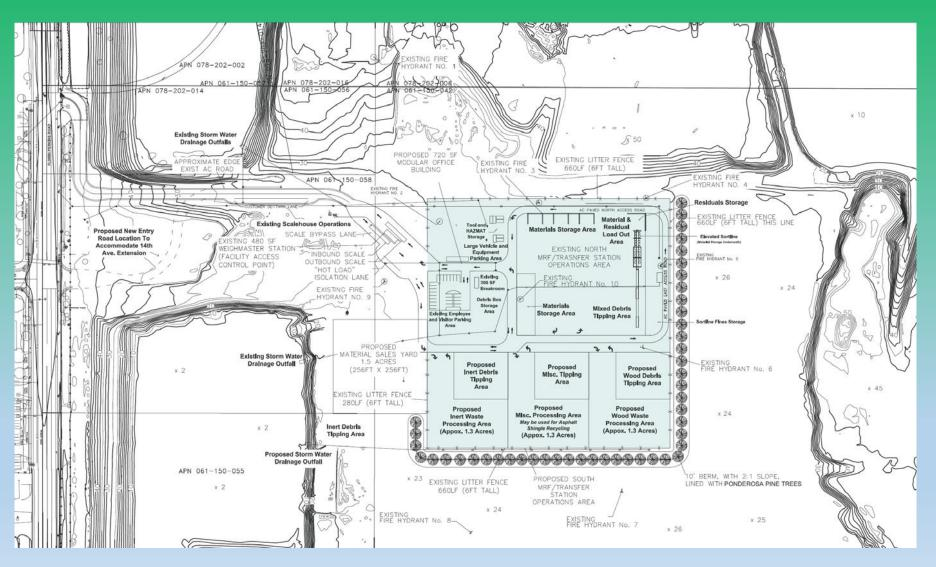


Footprints (cont'd)





Site Plan

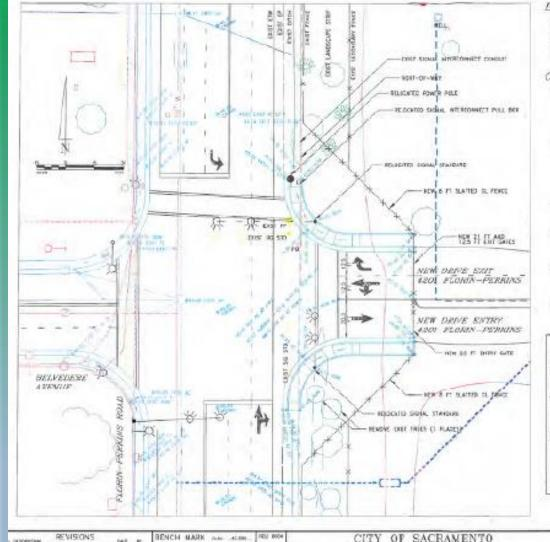


Site Improvements

- New Site Entrance
- Tree-lined Berm along Eastern and Southern Boundaries
- Perimeter Fence Improvements
- Electrical Upgrade
- New Office Structure



Belvedere Ave and Florin Perkins Road Intersection Improvements



BASE TOPOGRAPHY REFERENCE AND NOTES:

PROBABILISTINEYS, PHOTO CATE 12-13-2101. VORTICA, CARLIM NAVO BR, 2 FOOT COMPOUR NYERIAL, BAGILLAR VORTICA, DATUM MAS BEEN AUDISTRIP FICE NAVE AS INDICATE BY DATUM MASS ITT OF COTT BY NO. 316-73. LOCAL NAVY BR ADMINISTER NAT DOWN DESTROY STREET, DATE MASS IT OF COTT BY NO. 316-73. LOCAL NAVY BR ADMINISTRATION OF THE MERROY STREET, NAC. 7 65 -12-5. FOOT, BASED UPON THE TO COTT BY NO. 316-73 (SE COMPAR 2390 AT AND ROOMS-PRINCE STAND), AND REPORTED TO SACRAMENTO COUNTY BY NO. 121-35 (SEC 2 CS 8 SSSS), LOCATED 275 FED 558 OF THE NOTIFICATION FEDERAL ADMINISTRATION OF STREET, ADMINISTRATION OF PRINCEPOR STANDARD O

CIVIL ENGINEERS GENERAL NOTES:

- IN MICHAEL OF THE RETHINGS AS WEST FRANCE TO THE MACE CONSIDERARY SAURCE WITH, COTTON, PROCESSION OF MICHAEL WASHES, CONVINCENT THEM MADERN WHITE, DISTORTED BY THE MADERN WHITE AND THE MADERN WASHES, ONLY OF THE THEODOLOGY MADERN WASHES, ONLY OF THE THE MADERN WASHES, ONLY OF THE THE MADERN WASHES, OF THE M
- 8 SHAR INTERSECTION PLANTAGE AND CARL VERTICAL DATA OF EXTERNIC CATTLE FRANKER HAVE SEEN NAMEDOD TOOL CITY OF COMMUNICATION AND RELIEVES IMPROVIMENTS COTY PROJECT SO, S.—100, THIS R. RAIS SITUATED CITY AND ARE ARRANGED AND RELIEVES IMPROVIMENTS COTY PROJECT SO, S.—100, THIS R. RAIS SITUATED CITY AND ARE THE PROPERTY OF THE PROPER
- 3) HORROSTA, CONTROL FOR HISTORIUM DETROL AS OCCUPED HAVE DEDN TO TO COLUMN SAFETY OF TOW ARROW SHOWED HAVE DO THE COLUMN AND MEET INTO COLUMN AND MEET AND ARROW THAT THE SHOWEY COLUMN TO THE EXPECT THAT THE SHOWEY COLUMN TO THE EXPECT THAT THE SHOWEY COLUMN TO THE EXPECT HAVE THE SHOWED THAT ARE SHOWED THAT ARE ARREST. AND OPENING HEREON, ARE COMMONDED BY EXPECTED HORSON, AND THE LANGE THAT ARE SHOWED THE ARREST THAT ARE SHOWED TO THE AREA TO COLUMN SHOWS AND THE ARREST THAT ARE COLUMN TO COLUMN THE ARREST THAT ARE COLUMN TO COLUMN THE AREA OF THE ARREST THAT ARE COLUMN TO COLUMN THE AREA OF THE
- 4) WERT ALL ELEMENTS OF INTERSECTION LIVEL DESIGN THROUGH EARDET SERVITY PRIOR TO THE COMMERCIAL SECTION ASSOCIATION REPORT ANY RESERVANCE RETRIEVED RESERVE COLORISON, AND ANY OTHER COMMERC COMMERCE OF THE ART OF PROCEEDING COMMERCE CANDIDATES THROUGH AND ADMINISTRATION OF THE COMMERCE AND ADMINISTRATION OF THE COMMERCE OF THE CO
- b) THESE PLANS ARE TO BE USES SHAT BY THE PARTY FOR WHOM THET YEAR PRIMADE, AND SHAT FOR THE PERPOSE TURPOSE FOR HEACH THE YEAR INFORMET. ANY USE OF THESE PLANS FOR ANY OTHER PARTY. SHALL BE AT SUCH PARTY SHALL AND EXCLUSIVE WAS BY MICHIGAN PARTY. SHALL BE AT SUCH PARTY SHALL AND EXCLUSIVE WAS BY MICHIGAN PRIMADE. AND AND AND AND AND AND AND AND AND CONTAIN OF SLATERY WAS BY MICHIGAN COOPIES. OF CHIRA PERCENCION CARL YOUR OF THE SAME.
- THE COMMENT PLAN CAT FOR DEVINEY, FERCING CATE, AND ALL OTHER OMPENDEDES COTTON AT THE RESET OF MANY OF FLOOR PRODES CO.D (SEPARATE SUBMITIL AND SEMANT FERRE. THESE TEXTURE) AND SEMANTIC METION FOR MEROMATICAL AND CONTENTIAL PROPERTY ONLY.



INTERSECTION CENTRAL PROFILE NOT TO SCALE

REVISIONS DATE BY BENCH MARK DATE ALSON DESCRIPTION OF DESCRIPTION	200.00	F SACRAMENTO I SERVICES DEPARTMENT	FLORIN PERKINS/ FELVEDERE		1	C2
EC SECTIONS TO SECURIOR SEASONS SEASON	cost 36X brave on \$16 critical	0.001.001.001.001.001.001.001.001.001.0	INTERSECTION: 4TH LEG INTERSECTION CIVIL DETAIL	z z	ž,	X



Existing View from the Northeast Corner of Property Looking Southwest Towards Site






Site Are





Existing View from the Northeast Corner of Property Looking Southwest Towards Site with Berm and Landscaping









Existing View from the Northeast Corner of Property Looking Southwest Towards Site with Berm, Landscaping, and Fencing Improvements.





Site Area





Existing View from the Southwest Corner of the Property Looking Northeast Towards Site









Existing View from the Southwest Corner of the Property Looking Northeast Towards Site with Berm and Landscaping









Existing View from the Southwest Corner of the Property Looking Northeast Towards Site with Berm, Landscaping, and Fencing Improvements









Benefits

- Increased recycling of construction, demolition and other solid wastes
 - Good for Planet Earth and Compliance with California's AB 341
- Job Creation (10+ additional positions)
- Increased Availability of Recycled Materials for Purchase vs. Virgin Materials
- GHG Emissions Reduction
 - Producing finished product onsite minimizes additional transport.



Environmental Impact Review Findings

- All environmental factors are mitigated to pose less than or no significant environmental effect.
- The following items are included in the mitigation monitoring plan:
 - Noise
 - Biological Resources
 - Cultural Resources



Noise

- Potential for nighttime exceedance of noise levels along northern parcel.
 - Between 6am and 7am.
 - Additional survey to be conducted upon issue of first occupancy permit.
 - Modified hours on processing.
 - Additional source-specific noise control measures.











Cultural/Biological Resources

- Additional studies to be conducted prior to development outside 10-Acre footprint.
- Highly Disturbed Site
 - Former Quarry (20+ feet below street level)
 - Former Inert Landfill Operation
 - Currently Undergoing Landfill Closure
 - 10-Year Process
 - Ongoing Site Maintenance



Project Support

Support from the Sacramento Environmental Commission would be greatly appreciated!!!



Questions & Answers

I can be contact with any questions:

Abel Pereira 408-786-8383 abel@zankerrecycling.com

